Table of Contents

13.01.09 - THE TAKING OF GAME BIRDS

000.	009. (RESERVED)	. 3
010.	DEFINTIONS	. 3
011.	099. (RESERVED)	. 3
100.	TAGS, STAMPS, PERMITS, AND VALIDATIONS	. 3
101.	199. (RESERVED)	. 4
200.	IDENTIFICATION OF SPECIES IN POSSESSION AND DURING	
	TRANSPORTATION OR SHIPMENT	
201.	299. (RESERVED)UPLAND GAME BIRD METHODS OF TAKE	. 5
	MIGRATORY GAME BIRD METHODS OF TAKE	
302.	399. (RESERVED)	. 5
	AREAS CLOSED TO HUNTING OF GAME BIRDS	. 5
401.	GAME PRESERVES OPEN TO THE HUNTING OF MIGRATORY GAME BIRDS.	. 8
402.	449. (RESERVED)	. 8
450.	WOUNDING - RETRIEVING.	. 8
451.	499. (RESERVED)	. 8
500.	OFFICIAL SHOOTING HOURS FOR MIGRATORY GAME BIRDS	. 8
501.	TABLE 501 - OFFICIAL SHOOTING HOURS FOR MOURNING DOVE AND	
	EARLY SEPTEMBER CANADA GOOSE, AND SANDHILL CRANE HUNTING	. 8
502.	TABLE 502 - OFFICIAL SHOOTING HOURS FOR DUCKS, GEESE, AMERICA	Ν
	COOT, AND COMMON SNIPE (See footnote).	
503.	TABLE 503 - OFFICIAL SHOOTING HOURS FOR DUCKS, GEESE, AMERICA	
	COOT, AND COMMON SNIPE (See footnote).	
504.	TABLE 504 - OFFICIAL SHOOTING HOURS FOR DUCKS, GEESE, AMERICA	N
- 0-	COOT, AND COMMON SNIPE (See footnote).	
	TABLE 505 - OFFICIAL SHOOTING HOURS FOR DUCKS, GEESE, AMERICA COOT, AND COMMON SNIPE (See footnote).	21
	599. (RESERVED)	25
600.	PHEASANT SEASONS, BAG AND POSSESSION LIMITS	25
	CHUKAR PARTRIDGE SEASONS, BAG AND POSSESSION LIMITS	
	GRAY PARTRIDGE SEASONS, BAG AND POSSESSION LIMITS	26
603.	BOBWHITE QUAIL AND CALIFORNIA QUAIL SEASONS, BAG AND POSSESSION LIMITS.	27
604.	FOREST GROUSE (BLUE, RUFFED, AND SPRUCE)	27
605.	SAGE GROUSE SEASONS, BAG AND POSSESSION LIMITS	27
606.	SHARP-TAILED GROUSE SEASONS, BAG AND POSSESSION LIMITS 2	27
	WILD TURKEY SEASONS, BAG AND POSSESSION LIMITS	
	699. (RESERVED)	
700.	MANAGEMENT UNIT DESCRIPTIONS	29
800.	799. (RESERVED)	35

Table of Contents (cont'd)

801 899. (RESERVED)	36
900. MIGRATORY GAMÉ BIRD SEASONS, BAG AND POSSESSION LIMITS.	
901 999 (RESERVED)	30



IDAPA 13 TITLE 01 Chapter 09

13.01.09 - THE TAKING OF GAME BIRDS

000. -- 009. (RESERVED).

010. DEFINTIONS.

- 01. Commission. The Idaho Fish and Game Commission. (8-12-95)T
- 02. Department. The Idaho Department of Fish and Game. (8-12-95)T
- O3. Document. Any license, tag, stamp, permit, or form issued by the Idaho Department of Fish and Game. (8-12-95)T
- 04. Vendor. Any individual, partnership, or corporation approved by the department for the sale of its documents. (8-12-95)T
 - 05. License(s). Means any license, tag, permit, stamp, or application issued by the department.
 (8-12-95)T
- 06. Person. As defined in Idaho Code Section 36-202(f) as "an individual, partnership, corporation, company, or any other type of association, and any agent or officer of any partnership, corporation, company, or any other type of association". (8-12-95)T

011. -- 099. (RESERVED).

100. TAGS, STAMPS, PERMITS, AND VALIDATIONS.

- 01. Pheasant, Quail, or Partridge. No person, seventeen (17) years of age or older, shall hunt pheasant, quail, or partridge without having in his possession the appropriate hunting license and a valid upland game bird permit signed in ink across it face by the hunter possessing it. The upland game permit shall be valid from January 1 through December 31 of each year. (7-1-93)
- 02. Ducks, Geese, or Brant. No person, seventeen (17) years of age or older, shall hunt ducks, geese, or brant without having in his possession the appropriate hunting license and a valid Idaho migratory waterfowl stamp signed in ink across its face by the hunter possessing it. The migratory waterfowl stamp shall be valid from July 1 through June 30 of each year of each year. (7-1-93)
- 03. Wild Turkey. No person shall hunt wild turkey without having in his possession the appropriate hunting license, tag, and controlled hunt permit. Persons obtaining and using tags, stamps and permits must comply with the following requirements:

 (7-1-93)
 - a. Tags issued for wild turkey are valid for any general season hunt. (7-1-93)
- b. Permits for Controlled Hunts: Any person who receives a controlled hunt permit for wild turkey is prohibited from hunting in any other wild turkey hunt. (7-1-93)
- c. Nonresident permit limitations: On controlled hunts with ten (10) or fewer permits, not more than one (1) permit will be issued to a nonresident. On controlled hunts with more than ten (10) permits, not more than ten percent (10%) of the permits may be issued to nonresidents. (7-1-93)
- d. Eligibility: The holders of valid hunting licenses are eligible to apply for controlled hunts subject to the following restrictions: (7-1-93)
 - i. Holders of a Type 208 Nongame Hunting License may not apply for any controlled hunt. (7-1-93)

- ii In the event a permit is issued based on erroneous information, the permit will be invalidated and the person will remain on the drawn list. (7-1-93)
- e. Applications: Applications for controlled hunts shall be made on a form prescribed by the Department and must be received at the Headquarters Office of the Idaho Department of Fish and Game or postmarked not later than February 15, annually. Applications must comply with the following requirements:

(2-7-95)

- i. Holders of a Duplicate License (Type 501) must use their original license number to apply for a controlled hunt. Duplicate license numbers will not be accepted. (7-1-93)
- ii. Only one (1) application card per person or group will be accepted. Additional application cards will result in all applicants being declared ineligible. (7-1-93)
- iii. Fees: Applicants for controlled hunts must submit a five dollar (\$5) non-refundable application fee with their application. The fee is five dollar (\$5) for each applicant; one dollar (\$1) of this fee may be donated to the Citizens Against Poaching Program. If you are successful, you will be issued a permit that entitles you to purchase the appropriate controlled hunt tag, beginning April 1, at any license vendor or Fish and Game office by presenting your hunting license and controlled hunt permit. (2-7-95)
- iv. A single payment (either cashier's check, money order, certified check, or personal check) may be submitted to cover fees for all applications in the same envelope. If a check or money order is insufficient to cover the fees, all applications will be voided and returned.

 (2-7-95)
- v. A "group application" is defined as two (2) hunters applying for the same controlled hunt on the same application. (2-7-95)
 - vi. Hunting license and tag fees will NOT be refunded to unsuccessful applicants. (7-1-93)
- f. Drawing information: Single or group applications which are not drawn for the first choice hunt will automatically be entered into a second choice drawing provided the second choice hunt applied for has not been filled.

 (7-1-93)
- g. Tag validation and attachment: Immediately after any wild turkey is killed, the turkey tag must be validated and securely attached to the wild turkey. (7-1-93)
- h. To validate the tag, the hunter must cut out and completely remove two triangles on the border of the tag, one for the month and one for the day of the kill. (7-1-93)
 - i. The tag must remain attached so long as the turkey is in transit or storage. (7-1-93)

101. -- 199. (RESERVED).

200. IDENTIFICATION OF SPECIES IN POSSESSION AND DURING TRANSPORTATION OR SHIPMENT.

Any person in possession of or transporting or shipping any game birds must comply with the following requirements: (7-1-93)

- 01. Wild Turkey. The beard or spurred leg of wild turkey must be left naturally attached to the carcass. (7-1-93)
- 02. ALL Other Game Birds. One fully-feathered wing or the head must be retained on all other dressed game birds to permit identification as to species and sex while being transported between the place where taken and the personal abode of the possessor OR between the place where taken and a commercial processing or storage facility.

 (7-1-93)

201. -- 299. (RESERVED).

300. UPLAND GAME BIRD METHODS OF TAKE.

- 01. Taking of Upland Game Birds. No person shall take upland game birds: (7-1-93)
- a. Except wild turkey, from one-half hour after sunset to one-half hour before sunrise. Pheasants shall not be taken before twelve o'clock noon on the opening day in certain counties (see Rule 11, Pheasant Seasons). Wild turkey shall not be taken between sunset and one-half hour before sunrise. (7-1-93)
- b. With a trap, snare, net, crossbow, firearms EXCEPT a shotgun using shells not exceeding three and one-half (3-1/2) inches maximum length, slingshot, hand-held or thrown missiles, EXCEPT forest grouse. Forest grouse shall not be taken with a trap, snare, net, or crossbow. (7-1-93)
- c. From boats or other craft having a motor attached UNLESS the motor is completely shut off and forward progress has ceased, or if the boat is drifting naturally, or if it is propelled only by paddle, oars, or pole, or if it is beached, moored, or resting at anchor. (7-1-93)
 - d. By the use or aid of any electronic call. (7-1-93)
 - e. By the aid of baiting. Bait is defined as any substance placed to attract upland game birds. (7-1-93)
 - 02. Wild Turkey. In addition to the methods listed above, wild turkey may not be taken: (7-1-93)
 - a. With lead shot exceeding BB size. (7-1-93)
 - b. With steel shot exceeding T size. (7-1-93)
 - c. By the use of dogs. (3-23-94)

301. MIGRATORY GAME BIRD METHODS OF TAKE.

- 01. Waterfowl. No person shall take ducks (including mergansers), geese or coots: (8-21-95)T
- a. While in possession of shot other than nontoxic shot approved by the U. S. Fish and Wildlife Service, Federal Register, 50 CFR Part 20 (for the 1995-96 season, the Service has approved only steel shot, and bismuth-tin shot in a mixture of approximately ninety-seven percent (97%) bismuth and three percent (3%) tin).

 (8-21-95)T
 - b. While in possession of steel shot larger than T size 0.20 inches in diameter). (8-21-95)T
- c. While in possession of bismuth-tin shot (in a mixture of approximately ninety-seven percent (97%) bismuth and three percent (3%) tin) larger than BB size (0.18 inches in diameter). (8-21-95)T
- 02. Doves and Common Snipe. No person shall take mourning dove or common snipe while in possession of shot other than steel shot T size (0.20 inches in diameter) or smaller, or lead or bismuth-tin (in a mixture of approximately ninety-seven percent (97%) bismuth and three percent (3%) tin) shot BB size (0.18 inches in diameter) or smaller.

 (8-21-95)T

302. -- 399. (RESERVED).

400. AREAS CLOSED TO HUNTING OF GAME BIRDS.

- 01. General. Hunting, killing, or molesting of any game bird is prohibited in the following areas:
 - (7-1-93)
- a. Craters of the Moon National Monument in Blaine and Butte Counties. (7-1-93)

- b. Hagerman Fossil Beds National Monument in Twin Falls County, EXCEPT that portion within an area fifty (50) feet in elevation above the high water level of the Snake River (the upslope area is marked by yellow fiberglass markers, and hunting is permitted downslope to the river). (8-21-95)T
 - c. Harriman State Park Wildlife Refuge in Fremont County. (7-1-93)
- d. Idaho National Engineering Laboratory site in Bingham, Bonneville, Butte, Clark, and Jefferson Counties. (7-1-93)
 - e. Nez Perce National Historical Park in Clearwater, Idaho, and Nez Perce Counties. (7-1-93)
- f. That portion of Ada County within Veterans Memorial Park and the area between State Highway 21 and the New York Canal from the New York Canal Diversion Dam downstream to the Boise City limits. (7-1-93)
 - g, Yellowstone National Park in Fremont County. (7-1-93)
- h. Fort Boise Wildlife Management Area (WMA) in Canyon County from September 15 through the end of the waterfowl hunting season in the area enclosed by the following boundary: Beginning at the bridge across Sand Hollow Creek on Old Fort Boise Road approximately one hundred (100) yards west of the WMA headquarters, then north along the east bank of Sand Hollow Creek to its confluence with the Snake River, then north and northeast downstream along the east bank of the Snake River to the WMA boundary fence, then south and southeast along the WMA boundary fence to Old Fort Boise Road, then west on Old Fort Boise Road to the point of beginning. (7-1-93)
- i. Roswell Marsh Wildlife Habitat Area in Canyon County on Sundays, Mondays, Tuesdays and Wednesdays from September 15 through the end of the waterfowl hunting season in the area enclosed by the following boundary: Beginning at the entrance to the Habitat Area parking lot on the south side of State Highway 18 (approximately two (2) miles west of the town of Roswell), then west, south, west and south along the Habitat Area boundary fence to the southwest corner of the Habitat Area, then east along the Habitat Area boundary fence to the southeast corner of the Habitat Area (approximately ten (10) feet east of East Alkali Drain), then north, generally northeast and east along the Habitat Area boundary fence to Pebble Lane, then north along Pebble Lane to State Highway 18, then west along State Highway 18 to the entrance to the Habitat Area parking lot, the point of beginning.
- i. On any of those portions of federal refuges, State game preserves, State wildlife management areas, bird preserves, bird refuges, and bird sanctuaries for which bird hunting closures have been declared by legislative or Commission action EXCEPT as otherwise expressly stated below in Section 410 under Game Preserves Open to Hunting of Game Birds. (7-1-93)
- 02. Migratory Game Birds. In addition to the areas listed above, hunting, killing, or molesting of any migratory game bird EXCEPT mourning dove is prohibited in the following areas. Areas CLOSED to hunting of migratory game birds:

 (7-1-93)
- a. Fort Hall Indian Reservation in Bingham, Bannock, and Power Counties within three hundred (300) yards each way of the Fort Hall Bluffs from Bigbend Boat Launch to the west boundary of the Fort Hall Indian Reservation, and within one hundred (100) yards of any improved roadway or inhabited dwelling any place within the reservation boundary. (7-1-93)
- b. Hagerman Wildlife Management Area (WMA) in Gooding County in the area enclosed by the following boundary: Beginning at a point two hundred (200) yards west of the point at which U.S. Highway 30 crosses the south bank of Gridley Island, then northwest along a line two hundred (200) yards southwest of and parallel to U.S. Highway 30 to a point two hundred (200) yards west of the junction of U.S. Highway 30 and the WMA entrance, then west and north and east along a line two hundred (200) yards outside of the WMA boundary which is marked by a fence, to the point at which the fence meets U.S. Highway 30, then east and south along a line five hundred (500) yards outside of the WMA boundary to the Snake River, then downstream along the north bank of the Snake River and then along the south bank of Gridley Island to the point where U.S. Highway 30 crosses the south bank of Gridley Island, then two hundred (200) yards west of U.S. Highway 30 to the point of beginning.

(7-1-93)

- c. Hubbard Reservoir in Ada County including the shoreline area within two hundred (200) yards of the existing water line. (7-1-93)
- d. Mann's Lake in Nez Perce County in the area enclosed by the following boundary: Beginning at the junction of Reservation Line Road and Old Lapwai Road; then east along Old Lapwai Road to Soldiers Canyon, then south along the posted boundary between Sections 9 and 10, 15 and 16, and 21 and 22, Township 35 North, Range 4 West to Webb Canal, then southwest along Webb Canal to Webb Canal Grade, then west on Webb Canal Grade to Reservation Line Road, then north on Reservation Line Road to the point of beginning. (9-1-93)
- e. Mormon Reservoir in Camas County including the shoreline area within two hundred (200) yards of the ordinary high water line. (7-1-93)
- f. Pend Oreille River in Bonner County within two hundred (200) yards each way of the ordinary high water line two thousand sixty-two and one-half (2,062.5) feet above sea level from the U.S. Highway 95 long bridge at Sandpoint downstream to an imaginary line between Springy Point on the south side of the river and Dover Peninsula on the north side of the river. (7-1-93)
- g. Spokane River in Kootenai County from the U.S. Highway 95 bridge at Coeur d'Alene downstream to the Post Falls dam including the shoreline area within two hundred (200) yards of the ordinary high water line two thousand one hundred twenty-eight (2,128) feet above sea level. (7-1-93)
- h. Thompson Lake in Kootenai County in the area enclosed by the following center-of-roadway boundary and in the additional area within one hundred (100) yards of the exterior side of said boundary: Beginning at the junction of State Highway 97 and Thompson Lake Road 317 north of the town of Harrison, then along Thompson Lake Road 318 east of Thompson Lake, then along Blue Lake Road 318 to the junction of Anderson Lake Road 319 at Springston, then along Anderson Lake Road 319 to the Union Pacific Railroad tracks, then west along the Union Pacific Railroad tracks to the junction of State Highway 97 west of Harrison, then along State Highway 97 to the point of beginning. (7-1-93)
- 03. Geese. Areas CLOSED to the hunting of geese. In addition to the areas listed in Section 301 and Subsection 301.01 above, the hunting, killing, or molesting of any species of geese is prohibited in the following areas:

 (7-1-93)
- Canyon County in the area enclosed by the following roadway boundary and within one hundred fifty (150) feet of the exterior side of said boundary (except that the closure shall extend to one hundred (100) yards from the exterior side of said boundary along that section commencing at the junction of Lake Shore Drive and Rim Road, then south on Rim Road to west Lewis Lane, then east on west Lewis Lane to Lake Shore Drive, then along Lake Shore Drive to Emerald Road): Beginning approximately three fourths (3/4) of a mile south of the City of Nampa at the junction of State Highway 45 (12th Avenue Road) and Greenhurst Road, then west following Greenhurst Road to its junction with Middleton Road, then north following Middleton Road to its junction with Lake Lowell Avenue, then west following Lake Lowell Avenue to its junction with Lake Avenue, then north following Lake Avenue to its junction with West Roosevelt Avenue, then west following West Roosevelt Avenue to its junction with Indiana Avenue, then north following Indiana Avenue to its junction with State Highway 55 (Karcher Road), then west following State Highway 55 to its junction with Riverside Road, then south following Riverside Road to the Deer Flat National Wildlife Refuge boundary, then west along boundary fence below lower embankment as posted to Lake Shore Drive, then in a southeast direction following Lake Shore Drive to its junction with Marsing Road, then east and south on Lake Shore Drive to Rim Drive, then south on Rim Drive to West Lewis Lane, then east on West Lewis Lane to Lake Shore Drive, then southeast on Lake Shore Drive to State Highway 45, then north on State Highway 45 to its junction with Greenhurst Road, the point of beginning.
- b. Hagerman Valley in Gooding and Twin Falls Counties in the area enclosed by the following boundary: Beginning at the Gridley Island Bridge on the Snake River, then south and east on U.S. Highway 30 to Miracle Hot Springs, then east on Twin Falls County 4800 North Road (River Road) to Banbury Hot Springs, then upstream approximately three hundred (300) yards to the Banbury Pipeline crossing the Snake River, then east across the Snake River at the Banbury Pipeline, continuing due east to a point two hundred (200) yards east of the east rim of

the Snake River Canyon, then north along a line parallel to and two hundred (200) yards east of the Snake River Canyon rim to the Gooding County 3500 South Road (Camp Roach Road), then east on the 3500 South Road to the 1500 East Road, then north on the 1500 East Road to the 3200 South Road, then west on the 3200 South Road to the 1300 East Road, then north on the 1300 East Road to the 3000 South Road, then west on the 3000 South Road to a point (which is five hundred (500) yards east of the intersection of the 3000 South Road and the Hagerman National Fish Hatchery Road) five hundred (500) yards east of the Hagerman Wildlife Management Area (WMA) boundary, then north and west five hundred (500) yards outside the Hagerman WMA boundary to U.S. Highway 30, then west and south two hundred (200) yards outside the Hagerman WMA boundary to the 2900 South Road, then west on the 2900 South Road to the 900 East Road, then due south to a point two hundred (200) yards north of the Snake River, then west and north two hundred (200) yards outside the high water line on the east bank of the Snake River to Lower Salmon Dam, then west across the Snake River, then south, southwest and east two hundred (200) yards outside the high water line on the west bank of the Snake River (including the Idaho Power Upper Salmon Dam diversion canal) to the Gridley Bridge on U.S. Highway 30, the point of beginning.

- c. The Snake River and that area within one (1) mile of the Snake River in Adams, Idaho, and Nez Perce Counties from Hells Canyon Dam downstream to China-Garden Creek (opposite the Oregon-Washington state line). (7-1-93)
- d. Minidoka and Cassia Counties in the area enclosed by the following boundary: Within two hundred (200) yards of the high water line of the Snake River from Milner Dam upstream to Meridian Road (north side of the Snake River) and 650 East Road (south side of the Snake River), approximately six and one-half (6 1/2) miles east of the City of Burley. (7-1-93)

401. GAME PRESERVES OPEN TO THE HUNTING OF MIGRATORY GAME BIRDS.

The David Thompson Preserve in Bonner County is open to the hunting of migratory game birds.

(7-1-93)

402. -- 449. (RESERVED).

450. WOUNDING - RETRIEVING.

No person shall wound or kill any game bird without making a reasonable effort to retrieve it and reduce it to possession. Every game bird wounded by hunting and reduced to possession shall be killed immediately and become a part of the daily bag limit.

(7-1-93)

451. -- 499. (RESERVED).

500. OFFICIAL SHOOTING HOURS FOR MIGRATORY GAME BIRDS.

- 01. Doves. Official shooting hours for mourning dove are from one-half (1/2) hour before sunrise until sunset (Standard Time). Beginning and ending times are shown in Table 501. (8-21-95)T)
- 02. Regular Season Ducks, Geese, American Coot and Common Snipe. Official shooting hours for ducks, geese, American coot and common snipe during regular seasons are from one-half (1/2) hour before sunrise until sunset (Standard Time). Beginning and ending times are shown in Tables 502 through 505. These tables must be adjusted for daylight savings time.

 (8-21-95)T
- 03. Special, Early September Canada Geese. Official shooting hours for Canada geese during early September seasons are from one-half (1/2) hour before sunrise until sunset (Standard Time). Beginning and ending times are shown in Table 501. (8-21-95)T

501. TABLE 501 - OFFICIAL SHOOTING HOURS FOR MOURNING DOVE AND EARLY SEPTEMBER CANADA GOOSE, AND SANDHILL CRANE HUNTING.

Official shooting hours for Benewah, Bonner, Boundary, Clearwater, Kootenai, Latah, Lewis, Nez Perce, and Shoshone Counties and that portion of Idaho County north of the Salmon River (Pacific time) in Column 1; Bannock, Bear Lake, Bingham, Bonneville, Caribou, Clark, Franklin, Fremont, Jefferson, Madison, Oneida, Power, and Teton Counties (Mountain time) in Column 2; Blaine, Butte, Camas, Cassia, Custer, Gooding, Jerome, Lemhi, Lincoln, Minidoka, And Twin Falls Counties (Mountain time) in Column 3; and Ada, Adams, Boise, Canyon, Elmore, Gem,

Owyhee, Payette, Valley, and Washington Counties and that portion of Idaho County south of the Salmon River (Mountain time) in Column 4.

	Column 1		Colu	mn 2
	Beginning	Ending	Beginning	Ending
September	A.M.	P.M.	A.M.	P.M.
1	5:38	7:31	6:25	8:05
2	5:39	7:29	6:26	8:04
3	5:41	7:27	6:27	8:02
4	5:42	7:25	6:28	8:00
5	5:43	7:23	6:29	7:59
6	5:45	7:21	6:30	7:57
7	5:46	7:19	6:31	7:55
8	5:48	7:17	6:32	7:53
9	5:49	7:15	6:33	7:52
10	5:50	7:13	6:34	7:50
11	5:52	7:11	6:35	7:48
12	5:53	7:09	6:36	7:46
13	5:54	7:07	6:37	7:44
14	5:56	7:05	6:39	7:43
15	5:57	7:03	6:40	7:41
16	5:58	7:01	6:41	7:39
17	6:00	6:59	6:42	7:37
18	6:01	6:57	6:43	7:35
19	6:02	6:55	6:44	7:34
20	6:04	6:53	6:45	7:32
21	6:05	6:51	6:46	7:30
22	6:06	6:49	6:47	7:28
23	6:07	6:47	6:48	7:26
24	6:08	6:45	6:49	7:25
25	6:09	6:42	6:50	7:24
26	6:11	6:40	6:52	7:22
27	6:12	6:38	6:53	7:20
28	6:13	6:35	6:54	7:18
29	6:14	6:33	6:55	7:16
30	6:15	6:31	6:56	7:14

	Colu	Column 3 Column 4		
	Beginning Ending		Beginning	Ending
September	A.M.	P.M.	A.M.	P.M.
1	6:31	8:13	6:38	8:21
2	6:32	8:12	6:39	8:19
3	6:33	8:10	6:40	8:17
4	6:34	8:08	6:42	8:15
5	6:35	8:07	6:43	8:14
6	6:36	8:05	6:44	8:12
7	6:37	8:03	6:45	8:10
8	6:38	8:01	6:46	8:08
9	6:39	8:00	6:47	8:06
10	6:40	7:58	6:48	8:05
11	6:41	7:56	6:49	8:03
12	6:42	7:54	6:50	8:01
13	6:43	7:53	6:52	7:59
14	6:45	7:51	6:53	7:57
15	6:46	7:49	6:54	7:56
16	6:47	7:47	6:55	7:54
17	6:48	7:45	6:56	7:52
18	6:49	7:43	6:57	7:50
19	6:50	7:41	6:58	7:48
20	6:52	7:39	6:59	7:46
21	6:53	7:37	7:01	7:45
22	6:54	7:36	7:02	7:43
23	6:55	7:35	7:03	7:41
24	6:56	7:33	7:04	7:39
25	6:58	7:31	7:05	7:37
26	6:59	7:29	7:06	7:35
27	7:00	7:27	7:08	7:34
28	7:02	7:25	7:09	7:32
29	7:03	7:23	7:10	7:30
30	7:04	7:21	7:11	7:28

(12-7-94)

502. TABLE **502** - OFFICIAL SHOOTING HOURS FOR DUCKS, GEESE, AMERICAN COOT, AND COMMON SNIPE (See footnote). Official shooting hours for Benewah, Bonner, Boundary, Clearwater, Kootenai, Latah, Lewis, Nez Perce, and Shoshone Counties and that portion of Idaho County north of the Salmon River (Pacific time).

	Beginning	Ending
September	A.M.	P.M.
28	5:13	5:35
29	5:14	5:33
30	5:15	5:31

	Beginning	Ending
October	A.M.	P.M.
1	5:16	5:28
2	5:18	5:27
3	5:19	5:25
4	5:20	5:23
5	5:21	5:21
6	5:23	5:19
7	5:24	5:17
8	5:25	5:15
9	5:27	5:13
10	5:28	5:11
11	5:30	5:09
12	5:31	5:08
13	5:32	5:06
14	5:34	5:04
15	5:35	5:02
16	5:36	5:00
17	5:38	4:58
18	5:39	4:57
19	5:41	4:55
20	5:42	4:53
21	5:43	4:51

	Beginning	Ending
October	A.M.	P.M.
22	5:45	4:50
23	5:46	4:48
24	5:48	4:46
25	5:49	4:45
26	5:50	4:43
27	5:52	4:41
28	5:53	4:40
29	5:55	4:38
30	5:56	4:37
31	5:58	4:35

	Beginning Ending	
Nov.	A.M.	P.M.
1	5:59	4:34
2	6:01	4:32
3	6:02	4:31
4	6:03	4:29
5	6:05	4:28
6	6:06	4:27
7	6:08	4:25
8	6:09	4:24
9	6:11	4:23
10	6:12	4:21
11	6:14	4:20
12	6:15	4:19
13	6:16	4:18
14	6:18	4:17
15	6:19	4:16
16	6:21	4:14
17	6:22	4:13
18	6:24	4:12

	Beginning	Ending
Nov.	A.M.	P.M.
19	6:25	4:12
20	6:26	4:11
21	6:28	4:10
22	6:29	4:09
23	6:30	4:08
24	6:32	4:07
25	6:33	4:07
26	6:34	4:06
27	6:36	4:05
28	6:37	4:05
29	6:38	4:04
30	6:39	4:04

	Beginning	Ending		Beginning	Ending
December	A.M.	P.M.	January	A.M.	P.M.
1	6:41	4:03	1	7:02	4:12
2	6:42	4:03	2	7:02	4:13
3	6:43	4:03	3	7:02	4:14
4	6:44	4:02	4	7:02	4:15
5	6:45	4:02	5	7:01	4:16
6	6:46	4:02	6	7:01	4:17
7	6:47	4:02	7	7:01	4:18
8	6:48	4:01	8	7:01	4:19
9	6:49	4:01	9	7:00	4:20
10	6:50	4:01	10	7:00	4:22
11	6:51	4:01	11	7:00	4:23
12	6:52	4:01	12	6:59	4:24
13	6:53	4:01	13	6:59	4:25
14	6:54	4:02	14	6:58	4:27
15	6:55	4:02	15	6:58	4:28
16	6:55	4:02	16	6:57	4:29

	Beginning	Ending		Beginning	Ending
December	A.M.	P.M.	January	A.M.	P.M.
17	6:56	4:02	17	6:56	4:31
18	6:57	4:03	18	6:56	4:32
19	6:57	4:03	19	6:55	4:33
20	6:58	4:03	20	6:54	4:35
21	6:59	4:04	21	6:53	4:36
22	6:59	4:04	22	6:52	4:38
23	6:59	4:05	23	6:51	4:39
24	7:00	4:06	24	6:51	4:40
25	7:00	4:06	25	6:50	4:42
26	7:01	4:07	26	6:49	4:43
27	7:01	4:08	27	6:47	4:45
28	7:01	4:08	28	6:46	4:46
29	7:01	4:09	29	6:45	4:48
30	7:01	4:10	30	6:44	4:49
31	7:02	4:11	31	6:43	4:51

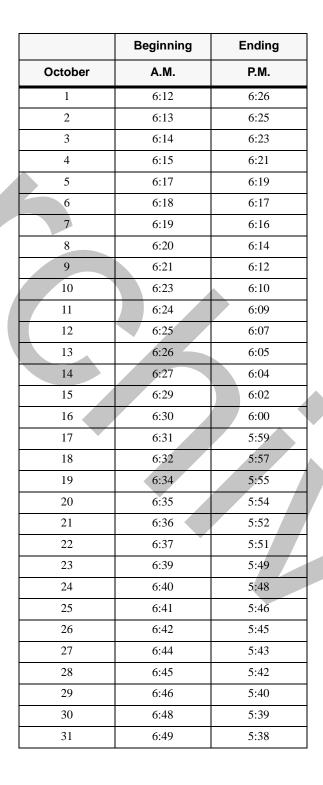
Footnote. Times shown are "Standard" and must be adjusted for "Daylight Savings Time" which ends at 2:00 a.m. on the last Sunday of October. To make the adjustment add one (1) hour from September 28 through the last Saturday of October.

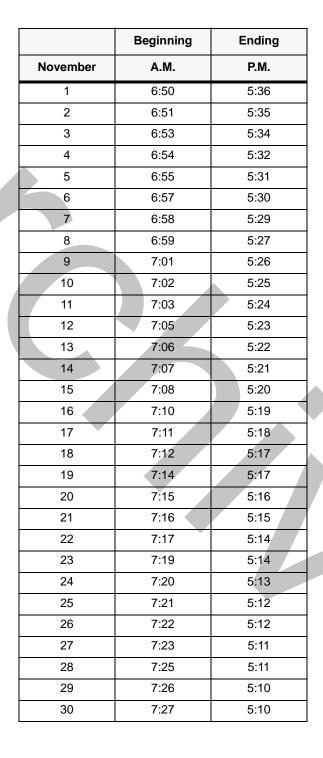
(8-21-95)T

503. TABLE 503 - OFFICIAL SHOOTING HOURS FOR DUCKS, GEESE, AMERICAN COOT, AND COMMON SNIPE (See footnote).

Official shooting hours for Ada, Adams, Boise, Canyon, Elmore, Gem, Owyhee, Payette, Valley, and Washington Counties and that portion of Idaho County south of the Salmon River (Mountain time).

	Beginning	Ending
September	A.M.	P.M.
28	6:09	6:32
29	6:10	6:30
30	6:11	6:28







December 1	A.M.	P.M.			
1		1 ./VI.	January	A.M.	P.M.
	7:28	5:10	1	7:48	5:19
2	7:29	5:09	2	7:48	5:20
3	7:30	5:09	3	7:48	5:21
4	7:31	5:09	4	7:48	5:22
5	7:32	5:09	5	7:48	5:23
6	7:33	5:08	6	7:48	5:24
7	7:34	5:08	7	7:48	5:25
8	7:35	5:08	8	7:48	5:26
9	7:36	5:08	9	7:48	5:27
10	7:37	5:08	10	7:47	5:28
11	7:38	5:08	11	7:47	5:29
12	7:39	5:08	12	7:47	5:30
13	7:40	5:09	13	7:46	5:31
14	7:40	5:09	14	7:46	5:33
15	7:41	5:09	15	7:45	5:34
16	7:42	5:09	16	7:45	5:35
17	7:42	5:09	17	7:44	5:36
18	7:43	5:10	18	7:44	5:37
19	7:44	5:10	19	7:43	5:39
20	7:44	5:11	20	7:42	5:40
21	7:45	5:11	21	7:42	5:41
22	7:45	5:12	22	7:41	5:43
23	7:46	5:12	23	7:40	5:44
24	7:46	5:13	24	7:39	5:45
25	7:47	5:13	25	7:38	5:47
26	7:47	5:14	26	7:38	5:48
27	7:47	5:15	27	7:37	5:49
28	7:48	5:15	28	7:36	5:51
29	7:48	5:16	29	7:35	5:52
30	7:48	5:17	30	7:34	5:53
31	7:48	5:18	31	7:33	5:55

Footnote. Times shown are "Standard" and must be adjusted for "Daylight Savings Time which ends at 2:00 a.m. on the last Sunday of October. To make the adjustment add one (1) more hour from September 30 through the last Saturday of October. (8-21-95)T)

504. TABLE 504 - OFFICIAL SHOOTING HOURS FOR DUCKS, GEESE, AMERICAN COOT, AND COMMON SNIPE (See footnote).

Official shooting hours for Blaine, Butte, Camas, Cassia, Custer, Gooding, Jerome, Lemhi, Lincoln, Minidoka, and Twin Falls Counties (Mountain time).

	Beginning	Ending
September	A.M.	P.M.
28	6:02	6:25
29	6:03	6:23
30	6:04	6:21

	Beginning	Ending
October	A.M.	P.M.
1	6:05	6:19
2	6:06	6:17
3	6:08	6:16
4	6:09	6:14
5	6:10	6:12
6	6:11	6:10
7	6:12	6:09
8	6:13	6:07
9	6:14	6:05
10	6:16	6:04
11	6:17	6:02
12	6:18	6:00
13	6:19	5:59
14	6:20	5:57
15	6:21	5:55
16	6:23	5:54
17	6:24	5:52
18	6:25	5:50
19	6:26	5:49

	Beginning	Ending
October	A.M.	P.M.
20	6:28	5:48
21	6:29	5:46
22	6:30	5:44
23	6:31	5:43
24	6:32	5:41
25	6:34	5:40
26	6:35	5:38
27	6:36	5:37
28	6:37	5:35
29	6:39	5:34
30	6:40	5:33
31	6:41	5:31

	Beginning	Ending
November	A.M.	P.M.
1	6:41	5:30
2	6:43	5:29
3	6:44	5:27
4	6:45	5:26
5	6:47	5:25
6	6:48	5:24
7	6:49	5:23
8	6:50	5:21
9	6:52	5:20
10	6:53	5:19
11	6:54	5:18
12	6:56	5:17
13	6:57	5:16
14	6:58	5:15
15	6:59	5:14
16	7:01	5:13

	Beginning	Ending
November	A.M.	P.M.
17	7:02	5:13
18	7:03	5:12
19	7:04	5:11
20	7:06	5:10
21	7:07	5:09
22	7:08	5:09
23	7:09	5:08
24	7:10	5:07
25	7:12	5:07
26	7:13	5:06
27	7:14	5:06
28	7:15	5:05
29	7:16	5:05
30	7:17	5:05

	Beginning	Ending		Beginning	Ending
December	A.M.	P.M.	January	A.M.	P.M.
1	7:19	5:04	1	7:40	5:13
2	7:20	5:04	2	7:40	5:14
3	7:21	5:04	3	7:40	5:14
4	7:22	5:03	4	7:40	5:15
5	7:23	5:03	5	7:40	5:16
6	7:24	5:03	6	7:40	5:17
7	7:25	5:03	7	7:39	5:18
8	7:26	5:03	8	7:39	5:19
9	7:26	5:03	9	7:39	5:20
10	7:27	5:03	10	7:39	5:21
11	7:28	5:03	11	7:38	5:22
12	7:29	5:03	12	7:38	5:23
13	7:30	5:03	13	7:38	5:24
14	7:31	5:03	14	7:37	5:26

	Beginning	Ending		Beginning	Ending
December	A.M.	P.M.	January	A.M.	P.M.
15	7:31	5:04	15	7:37	5:27
16	7:32	5:04	16	7:36	5:28
17	7:33	5:04	17	7:36	5:30
18	7:33	5:05	18	7:35	5:31
19	7:34	5:05	19	7:35	5:32
20	7:35	5:05	20	7:34	5:33
21	7:35	5:05	21	7:33	5:35
22	7:36	5:06	22	7:33	5:36
23	7:36	5:07	23	7:32	5:37
24	7:36	5:08	24	7:31	5:38
25	7:36	5:08	25	7:30	5:40
26	7:36	5:09	26	7:29	5:41
27	7:37	5:09	27	7:29	5:42
28	7:37	5:10	28	7:28	5:44
29	7:37	5:11	29	7:27	5:45
30	7:37	5:12	30	7:26	5:46
31	7:37	5:13	31	7:25	5:48

Footnote. Times shown are "Standard" and must be adjusted for "Daylight Savings Time" which ends at 2:00 a.m. on the last Sunday of October. To make the adjustment add one (1) hour from September 28 through the last Saturday of October.

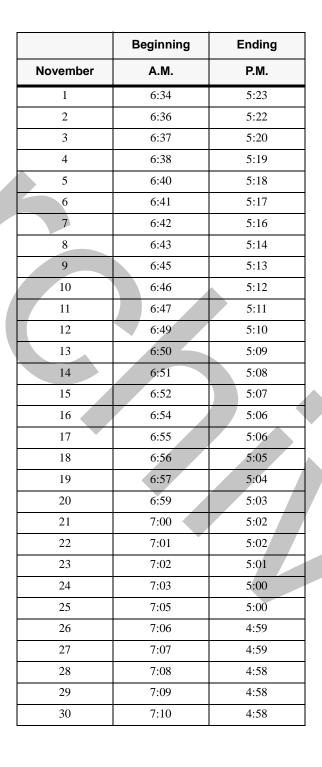
(8-21-95)T

505. TABLE 505 - OFFICIAL SHOOTING HOURS FOR DUCKS, GEESE, AMERICAN COOT, AND COMMON SNIPE (See footnote).

Official shooting hours for Bannock, Bear Lake, Bingham, Bonneville, Caribou, Clark, Franklin, Fremont, Jefferson, Madison, Oneida, Power, and Teton Counties (Mountain time).

	Beginning	Ending
September	A.M.	P.M.
28	5:54	6:18
29	5:55	6:16
30	5:56	6:14

	Beginning	Ending
October	A.M.	P.M.
1	5:57	6:12
2	5:58	6:10
3	6:00	6:09
4	6:01	6:07
5	6:02	6:05
6	6:03	6:03
7	6:04	6:02
8	6:05	6:00
9	6:06	5:58
10	6:08	5:57
11	6:09	5:55
12	6:10	5:53
13	6:11	5:52
14	6:12	5:50
15	6:13	5:48
16	6:15	5:47
17	6:16	5:45
18	6:17	5:43
19	6:18	5:42
20	6:20	5:40
21	6:21	5:39
22	6:22	5:37
23	6:23	5:36
24	6:24	5:34
25	6:26	5:33
26	6:27	5:31
27	6:28	5:30
28	6:29	5:28
29	6:31	5:27
30	6:32	5:26
31	6:33	5:24



	Beginning	Ending		Beginning	Ending
December	A.M.	P.M.	January	A.M.	P.M
1	7:11	4:57	1	7:32	5:07
2	7:13	4:57	2	7:32	5:08
3	7:14	4:57	3	7:32	5:08
4	7:15	4:56	4	7:32	5:09
5	7:16	4:56	5	7:32	5:10
6	7:17	4:56	6	7:32	5:11
7	7:18	4:56	7	7:31	5:12
8	7:19	4:56	8	7:31	5:13
9	7:19	4:56	9	7:31	5:14
10	7:20	4:56	10	7:31	5:16
11	7:21	4:56	11	7:30	5:17
12	7:22	4:56	12	7:30	5:18
13	7:23	4:56	13	7:30	5:19
14	7:24	4:56	14	7:29	5:20
15	7:25	4:57	15	7:29	5:21
16	7:25	4:57	16	7:28	5:22
17	7:26	4:57	17	7:28	5:24
18	7:26	4:58	18	7:27	5:25
19	7:27	4:58	19	7:27	5:26
20	7:28	4:58	20	7:26	5:27
21	7:28	4:59	21	7:25	5:29
22	7:29	4:59	22	7:25	5:30
23	7:29	5:00	23	7:24	5:31
24	7:30	5:01	24	7:23	5:32
25	7:30	5:01	25	7:22	5:34
26	7:30	5:02	26	7:21	5:35
27	7:31	5:02	27	7:21	5:36
28	7:31	5:03	28	7:20	5:38
29	7:31	5:04	29	7:19	5:39
30	7:31	5:05	30	7:18	5:40
31	7:31	5:05	31	7:17	5:42

Footnote. Times shown are "Standard" and must be adjusted for "Daylight Savings Time" which ends at 2:00 a.m. on the last Sunday of October. To make the adjustment add one (1) hour from September 28 through the last Saturday of October.

(8-21-95)T

506. -- 599. (RESERVED).

600. PHEASANT SEASONS, BAG AND POSSESSION LIMITS.

The following seasons, bag and possession limits shall apply:

(10-26-94)

- 01. Area 1. Area 1 includes Benewah, Bonner, Boundary, Clearwater, Idaho, Kootenai, Latah, Lewis, Nez Perce, and Shoshone Counties. (7-1-93)
 - a. Area 1 annual season begins the second Saturday of October and lasts 65 days. (10-26-94)
 - b. Area 1 daily bag limit is three (3) cocks. (7-1-93)
 - c. Area 1 possession limit after the first day of the season is six (6) cocks. (7-1-93)
- 02. Area 2. Area 2 includes Bannock, Bear Lake, Bingham, Blaine, Bonneville, Butte, Camas, Caribou, Cassia, Clark, Custer, Franklin, Fremont, Gooding, Jefferson, Jerome, Lemhi, Lincoln, Madison, Minidoka, Oneida, Power, Teton, and Twin Falls Counties. (7-1-93)
 - a. Area 2 annual season begins at noon on the third Saturday of October and lasts forty-four (44) days. (10-26-94)
- b. Area 2 daily bag limit is three (3) cocks. EXCEPT Market Lake Wildlife Management Area and Mud Lake Wildlife Management Area in Jefferson County and Sterling Wildlife Management Area in Bingham County is two (2) cocks. (7-1-93)
- c. Area 2 possession limit after the first day of the season is six (6) cocks. EXCEPT Market Lake Wildlife Management Area and Mud Lake Wildlife Management Area in Jefferson County and Sterling Wildlife Management Area in Bingham County is four (4) cocks. (7-1-93)
- 03. Area 3. Area 3 includes Ada, Adams, Boise, Canyon, Elmore, Gem, Owyhee, Payette, Valley, and Washington Counties (including all islands in the Snake River EXCEPT PATCH AND PORTER ISLANDS).
 - (7-1-93)
- a. Area 3 annual season begins at noon (12:00 pm) on opening day, the third Saturday of October, and lasts fifty-eight (58) days. (10-26-94)
- b. Patch and Porter Islands: Opening Date is the third Saturday of October. Closing Dates: (Will be the same as those set for these areas by the Oregon Fish and Game Commission. Check with Idaho regional offices for dates or see Oregon small game regulations.) (10-26-94)
- c. Area 3 daily bag limit is three (3) cocks. EXCEPT Fort Boise Wildlife Management Area (including Gold Island) in Canyon County, C.J. Strike Wildlife Management Area in Owyhee County, Kennedy-Keifer segment of the Lower Payette River Wildlife Management Area in Payette County and Montour Management Area in Gem County is two (2) cocks. (7-1-93)
- d. Area 3 possession limit after the first day of the season is six (6) cocks. EXCEPT Fort Boise Wildlife Management Area (including Gold Island) in Canyon County, C.J. Strike Wildlife Management Area in Owyhee County, Kennedy-Keifer segment of the Lower Payette River Wildlife Management Area in Payette County and Montour Management Area in Gem County is four (4) cocks. (7-1-93)
 - 04. WMA Pheasant Permit.

(10-26-94)

IDAHO ADMINISTRATIVE CODE - 1996 Department of Fish and Game

IDAPA 13.01.09 Taking of Game Birds

a. Permit Requirement. Any person hunting for or having a pheasant in his or her possession on any of the Wildlife Management Areas listed in Subsections 600.02 and 600.03 must have a valid WMA Pheasant Permit in his or her possession. (10-26-94)

b. Bag limit. The annual bag limit under this permit is ten (10) cocks. (10-26-94)

c. Reporting. Any person issued a WMA Pheasant Permit must file a hunting report with the Department on a form prescribed by the Department not later than December 31 of the year that the permit is issued. (10-26-94)

601. CHUKAR PARTRIDGE SEASONS, BAG AND POSSESSION LIMITS.

The following seasons, bag and possession limits shall apply:

(10-26-94)

- 01. Area 1 includes Ada, Adams, Benewah, Blaine, Boise, Bonner, Boundary, Camas, Canyon, Cassia, Clearwater, Elmore, Gem, Gooding, Idaho, Jerome, Kootenai, Latah, Lewis, Lincoln, Minidoka, Nez Perce, Owyhee, Payette, Shoshone, Twin Falls, Valley, and Washington Counties. (7-1-93)
 - a. Area 1 annual season begins the third Saturday of September and lasts through December 31. (10-26-94)
 - b. Area 1 daily bag limit is eight (8). (7-1-93)
 - c. Area 1 possession limit after the first day of the season is sixteen (16). (7-1-93)
- 02. Area 2. Area 2 includes Bannock, Bear Lake, Bingham, Bonneville, Butte, Caribou, Clark, Custer, Franklin, Fremont, Jefferson, Lemhi, Madison, Oneida, Power, and Teton Counties. (7-1-93)
 - a. Area 2 annual season begins the third Saturday of September and lasts eighty-six (86) days. (10-26-94)
 - b. Area 2 daily bag limit is eight (8). (7-1-93)
 - c. Area 2 possession limit after the first day of the season is sixteen (16). (7-1-93)

602. GRAY PARTRIDGE SEASONS, BAG AND POSSESSION LIMITS.

The following seasons, bag and possession limits shall apply:

(10-26-94)

- 01. Area 1. Area 1 includes Ada, Adams, Benewah, Blaine, Boise, Bonner, Boundary, Camas, Canyon, Cassia, Clearwater, Elmore, Gem, Gooding, Idaho, Jerome, Kootenai, Latah, Lewis, Lincoln, Minidoka, Nez Perce, Owyhee, Payette, Shoshone, Twin Falls, Valley, and Washington Counties. (7-1-93)
 - a. Area 1 annual season begins the third Saturday of September and lasts through December 31. (10-26-94)
 - b. Area 1 daily bag limit is eight (8).

(7-1-93)

c. Area 1 possession limit after the first day of the season is sixteen (16).

(7-1-93)

- 02. Area 2. Area 2 includes Bannock, Bear Lake, Bingham, Bonneville, Butte, Caribou, Clark, Custer, Franklin, Fremont, Jefferson, Lemhi, Madison, Oneida, Power, and Teton Counties. (7-1-93)
 - a. Area 2 annual season begins the third Saturday of September and lasts eighty-six (86) days. (10-26-94)
 - b. Area 2 daily bag limit is eight (8).

(7-1-93)

c. Area 2 possession limit after the first day of the season is sixteen (16).

(10-26-94)

BOBWHITE QUAIL AND CALIFORNIA QUAIL SEASONS, BAG AND POSSESSION LIMITS. The following seasons, bag and possession limits shall apply: (10-26-94

- 01. Area 1 includes Bannock, Bear Lake, Benewah, Bingham, Bonner, Bonneville, Boundary, Butte, Caribou, Clark, Custer, Franklin, Fremont, Jefferson, Kootenai, Lemhi, Madison, Oneida, Power, Shoshone, and Teton Counties. Season for quail in Area 1 is CLOSED. (7-1-93)
- O2. Area 2 includes Ada, Adams, Blaine, Boise, Camas, Canyon, Cassia, Clearwater, Elmore, Gem, Gooding, Idaho, Jerome, Latah, Lewis, Lincoln, Minidoka, Nez Perce, Owyhee, Payette, Twin Falls, Valley, and Washington Counties. (7-1-93)
 - a. Area 2 annual seasons begins the third Saturday of September and lasts through December 31. (10-26-94)
 - b. Area 2 daily bag limit is ten (10) in the aggregate. (7-1-93)
 - c. Area 2 possession limit after the first day of the season is twenty (20) in the aggregate. (7-1-93)

604. FOREST GROUSE (BLUE, RUFFED, AND SPRUCE).

The following seasons, bag and possession limits apply statewide.

(10-26-94)

01. Season.: September 1 through December 31, annually.

(10-26-94)

02. Limit. Daily bag limit is four (4) in the aggregate.

- (7-1-93)
- 03. Possession Limit. Possession limit after the first day of the season is eight (8) in the aggregate.

(7-1-93)

605. SAGE GROUSE SEASONS, BAG AND POSSESSION LIMITS.

The following seasons, bag and possession limits shall apply:

(5-16-94)

- O1. Area 1. Includes the following counties: Ada, Adams, Benewah, Blaine County within the Salmon River drainage, Boise, Bonner, Boundary, Canyon, Clearwater, Custer County within the Salmon River drainage upstream from and including Valley Creek, Elmore EXCEPT that portion within the Camas Creek drainage and that portion north of Interstate 84 east of King Hill Creek, Gem, Idaho, Kootenai, Latah, Lewis, Nez Perce, Payette, Shoshone, Valley, and Washington Counties. Season for sage grouse in Area 1 is CLOSED. (7-1-93)
- O2. Area 2 includes the following counties or portions of counties. Bannock, Bear Lake, Bingham, Blaine County except that portion within the Salmon River drainage is CLOSED, Bonneville, Butte, Camas, Caribou, Cassia, Clark, Custer County EXCEPT that portion within the Salmon River drainage upstream from and including Valley Creek is CLOSED, Elmore County within the Camas Creek drainage and that portion north of Interstate 84 east of King Hill Creek, Franklin, Fremont, Gooding, Jefferson, Jerome, Lemhi, Lincoln, Madison, Minidoka, Oneida, Owyhee, Power, Teton, and Twin Falls Counties. (7-1-93)
 - a. Area 2 annual season begins the third Saturday of September and lasts thirty (30) days. (5-16-94)
 - b. Area 2 daily bag limit is three (3). (7-1-93)
 - c. Area 2 possession limit after the first day of the season is six (6). (7-1-93)

606. SHARP-TAILED GROUSE SEASONS, BAG AND POSSESSION LIMITS.

The following seasons, bag and possession limits shall apply:

(5-16-94)

01. Area 1 includes the following counties or portions of counties: Ada, Adams, Bannock County west of Interstate 15 and north of Interstate 86, Benewah, Bingham County west of Interstate 15, Blaine, Boise, Bonner, Bonneville County west of Interstate 15, Boundary, Butte, Camas, Canyon, Cassia County west of

Interstate 84 north of the Malta-Sublett Road and west of the Malta-Strevell Road, Clark County west of Interstate 15, Clearwater, Custer, Elmore, Gem, Gooding, Idaho, Jefferson County west of Interstate 15, Jerome, Kootenai, Latah, Lemhi, Lewis, Lincoln, Minidoka, Nez Perce, Owyhee, Payette, Power County north of Interstate 86, Shoshone, Twin Falls, Valley, and Washington County. (5-16-94)

- a. Season for sharp-tailed grouse in Area 1 is CLOSED. (5-16-94)
- 02. Area 2 includes the following counties or portions of counties: Bingham County east of Interstate 15, Bonneville County east of Interstate 15, Clark County east of Interstate 15, Fremont, Jefferson County east of Interstate 15, Madison, and Teton County. (5-16-94)
 - a. Area 2 annual season begins the third Saturday of September and lasts sixteen (16) days. (5-16-94)
 - b. Area 2 daily bag limit is two (2). (5-16-94)
 - c. Area 2 possession limit after the first day of the season is four (4). (5-16-94)
- O3. Area 3 includes the following counties or portions of counties: Bannock County east of Interstate 15 and south of Interstate 86, Bear Lake County, Caribou County, Cassia County east of Interstate 84 and that portion west of Interstate 84 south of the Malta-Sublett Road and east of the Malta-Strevell Road, Franklin County, Oneida County, and Power County south of Interstate 86. (5-16-94)
 - a. Area 3 annual season begins the third Saturday of September and lasts thirty (30) days. (5-16-94)
 - b. Area 3 daily bag limit is two (2). (5-16-94)
 - c. Area 3 possession limit after the first day of the season is four (4). (5-16-94)

607. WILD TURKEY SEASONS, BAG AND POSSESSION LIMITS.

The following seasons, bag and possession limits shall apply:

(10-26-94)

- 01. General Seasons: (2-7-95)
- a. General Season: That portion of Game Management Unit 1 within Boundary County and Game Management Unit 2 (Except Farragut State Park and Farragut WMA) and Game Management Unit 3 (see Section 700 for descriptions): Begins the third Monday after the second Monday of April and lasts fourteen (14) days, annually.
- b. General season: Game Management Units 8, 8A, 10A, 11, 11A, 12, 13, 14, 15, 16, 18, 22, 31, 32, 32A, 39, and 43 (see Section 700 for descriptions): Begins second Monday of April, and lasts twenty-eight (28) days, annually.
- 02. Controlled Hunts: There will be four hundred and eighty (480) permits available annually for the following controlled hunts: (12-12-95)T
- a. Starting the Saturday after the second Monday of April and lasting seven (7) days: Hunts 9001, 9003, 9006, 9008, 9010, 9013, 9016, 9020, and 9023. (12-12-95)T
- b. Starting the second Saturday after the second Monday of April and lasting nine (9) days: Hunts 9002, 9004, 9007, 9009, 9011, 9014, 9017, 9021, and 9024. (12-12-95)T
- c. Starting the third Monday after the second Monday of April and lasting fourteen (14) days: Hunts 9005, 9012, 9015, 9018, 9022, and 9025.
 - d. Starting the second Monday of April and lasting twenty-eight (28) days; Hunt 9019. (12-12-95)T
- 03. Bag and Possession Limits--Statewide: No person may take more than one (1) male or bearded wild turkey in any hunting season. (10-26-94)

04. Controlled Hunt Areas and Number of Permits Issued are as Follows:

Hunt	Controlled Hunt Area	No. of Permits
9001	901-1	30
9002	901-2	Unlimited
9003	901-3	5
9004	901-4	10
9005	901-5	10
9006	902-1	25
9007	902-2	50
9008	903-1	35
9009	903-2	70
9010	904-1	10
9011	904-2	20
9012	904-3	20
9013	905-1	20
9014	905-2	40
9015	905-3	40
9016	906-1	10
9017	906-2	20
9018	906-3	20
9019	938-1	15
9020	968A-1	5
9021	968A-2	5
9022	968A-3	5
9023	977-1	5
9024	977-2	5
9025	977-3	5
		480

(12-12-95)T

608. -- 699. (RESERVED).

700. MANAGEMENT UNIT DESCRIPTIONS.

01. Unit 1. ALL of BOUNDARY COUNTY and that portion of BONNER COUNTY north of the Pend Oreille River, Pend Oreille Lake and Clark Fork River. MYRTLE CREEK AND DAVID THOMPSON GAME

PRESERVES-CLOSED. (7-1-93)

- O2. Unit 2. Those portions of BONNER and KOOTENAI COUNTIES within the following boundary: Beginning at the intersection of the Idaho-Washington state line and the north bank of the Pend Oreille River, then east along said river to Pend Oreille Lake at the railroad trestle in the southeast corner of the city of Sandpoint, then south across said railroad trestle, then east and south along the western shoreline of said lake to the south boundary fence of Farragut State Park, then west along said fence to State Highway 54 at the west entrance to Farragut State Park, then west on State 54 to U.S. 95, then south on U.S. 95 to Lake Coeur d'Alene at the mouth of the Spokane River, then west along the southern bank of the Spokane River to the Idaho-Washington state line, then north along the state line to the point of beginning. (7-1-93)
- 03. Unit 3. Those portions of KOOTENAI, SHOSHONE, and BENEWAH COUNTIES within the following boundary: Beginning at Mission Point on the St. Joe River and State Highway 3, then northeast on State 3 to Interstate 90, then east on Interstate 90 to Kingston, then north on Forest Highway 9 (Coeur d'Alene River Road) to Forest Service Road 209 (North Fork of the Coeur d'Alene River Road), then northwest along said road to the watershed divide between the Coeur d'Alene River and Pend Oreille Lake, then northwest along said divide to Bernard Peak, then north to Steamboat Rock on Pend Oreille Lake, then west along the lake shore to the south boundary fence of Farragut State Park, then west along said fence to State Highway 54 at the west entrance of Farragut State Park, then west on State 54 to U.S. 95, then south on U.S. 95 to Coeur d'Alene Lake, then southeast along the eastern shoreline of Coeur d'Alene and Round Lakes to Mission Point, the point of beginning. (7-1-93)
- 04. Unit 4. Those portions of BONNER, KOOTENAI, and SHOSHONE COUNTIES within the following boundary: Beginning on the Idaho-Montana state line at the watershed divide between Pend Oreille Lake and the Coeur d'Alene River, then southeast along the state line to the watershed divide between the Coeur d'Alene and St. Joe rivers, then west along the divide to State Highway 3, then northeast on State Highway 3 to Interstate 90, then east on Interstate 90 to Kingston, then north on Forest Highway 9 (Coeur d'Alene River Road) to Forest Service Road 209 (North Fork of the Coeur d'Alene River Road), then northwest along Forest Road 209 to the watershed divide between the Coeur d'Alene River and Pend Oreille Lake, then northeast along the divide to the point of beginning.
- 05. Unit 4A. Those portions of BONNER and KOOTENAI COUNTIES within the following boundary: beginning on the Idaho-Montana State line at the watershed divide between Pend Oreille Lake and the Coeur d'Alene River, then southwest along the divide to Bernard Peak, then north to Steamboat Rock on Pend Oreille Lake, then northwest along the western shoreline of Pend Oreille Lake to the railroad trestle approximately one mile south of Sandpoint, then north on the railroad trestle to Sandpoint, then east along the north banks of Pend Oreille Lake and the Clark Fork River to the Idaho-Montana State line, then south on the state line to the point of beginning.
- 06. Unit 5. Those portions of BENEWAH and KOOTENAI COUNTIES within the following boundary: Beginning at the intersection of the Idaho-Washington state line and the Spokane River, then east along the southern bank of the Spokane River to U.S. 95 at Coeur d'Alene Lake, then southeast along the eastern shore line of Coeur d'Alene and Round lakes to Mission Point, then upstream along the northern bank of the St. Joe River to the mouth of St. Maries River, then upstream along the St. Maries River to the intersection of the St. Maries River and State Highway 3 near Mashburn, then south on State Highway 3 to the intersection of State Highway 6, then west on State Highway 6 to the watershed divide between the St. Maries and Palouse rivers, then northwest along the divide to West Dennis Peak, then west along the watershed divide between Hangman Creek and Palouse River to the Idaho-Washington state line, then north along the state line to the Spokane River, to the point of beginning. HEYBURN STATE PARK CLOSED.
- 07. Unit 6. Those portions of KOOTENAI, SHOSHONE, BENEWAH, CLEARWATER, and LATAH COUNTIES within the following boundary: Beginning at St. Maries, then downstream along the northern bank of the St. Joe River to Mission Point on State Highway 3, then north on State Highway 3 to the watershed divide between the St. Joe and Coeur d'Alene rivers, then east along the divide to the Moon Pass Road, then south on Moon Pass Road to Avery, then west on the St. Joe River Road to the Fishhook Creek Road (Forest Service Road 301), then south on Fishhook Creek Road to Breezy Saddle, then southwest on Forest Service Road 301 to White Rock Springs, then south along the watershed divide between the St. Maries River and Little North Fork of the Clearwater River over Stony Butte to Hemlock Butte, then northwest along the St. Maries River-Potlatch River watershed divide across

Bald Mountain to State Highway 6, then northeast on State Highway 6 to the intersection of State Highway 3, then north on State Highway 3 to the St. Maries River, then downstream to St. Maries, the point of beginning. (3-23-94)

- 08. Unit 8. Those portions of LATAH, NEZ PERCE, AND CLEARWATER COUNTIES within the following boundary: Beginning on the Idaho-Washington state line at the watershed divide between Hangman Creek and Palouse River, south along said divide to U.S. 95, then south along said highway to State Highway 6, then east along said highway to State Highway 9, then southeast along said highway to Deary, then south on State Highway 3 to Kendrick, then southeast along County Road P-1 through Southwick and Cavendish to the Clearwater River at Ahsahka, then downstream along said river to the Idaho-Washington state line, then north to the point of beginning.
- 09. Unit 8A. Those portions of BENEWAH, LATAH, CLEARWATER, and NEZ PERCE COUNTIES within the following boundary: beginning at Ahsahka on County Road P-1, then northwest along County Road P-1 through Southwick and Cavendish to State Highway 3, then northeast along State Highway 3 to Deary, then northwest along State Highway 9 to State Highway 6, then west along State Highway 6 to U.S. 95, then north along U.S. 95 to the watershed divide between Hangman Creek and Palouse River, then southeast along the divide to West Dennis Mountain, then southeast along the St. Maries watershed divide to Hemlock Butte, then south on Elk Creek Road (Forest Service Road 382.4) to Elk River, then south on the Dent Bridge-Elk River Road to the south shore line of Dworshak Reservoir, then along the southern shore line to Dworshak Dam, then downstream to the main Clearwater River, then down the Clearwater River to Ahsahka, the point of beginning. (2-7-95)
- 10. Unit 10A. Those portions of SHOSHONE, IDAHO and CLEARWATER COUNTIES within the following boundary: Beginning at the mouth of the North Fork of the Clearwater River, upstream to Dworshak Dam, then up Dworshak Reservoir along the southern shoreline to Dent Bridge, then north on the Elk River Road to Elk River, then north on the Elk Creek Road (Forest Service Road 382) to Hemlock Butte, then north along the watershed divide between the St. Maries and Little North Fork of the Clearwater Rivers over Stony Butte to White Rock Springs, then east on the Gold Center-Roundtop Road (Forest Service Road 301) to the Goat Mountain-Getaway Point Road (Forest Service Roads 457 and 220), then south along said road to Getaway Point, then due south to the Little North Fork of the Clearwater River, then downstream to Dworshak Reservoir, then along the east bank of the reservoir to the North Fork of the Clearwater River, then east along the north bank of the reservoir and the North Fork of the Clearwater River, to Forest Service Trail 17, then south along said trail to Cabin Point and the watershed divide between Orogrande and Weitas Creeks, then south along said divide to Hemlock Butte and its intersection with Forest Service Road 104, then southeast on said road to Lolo Motor Way (Forest Service Road 500), then south along said road to Mex Mountain-Smith Creek Road (Forest Service Road 101), then south along said road to the Middle Fork of the Clearwater River, then northwest along said river to the mouth of the North Fork of the Clearwater River, the point of beginning.
- 11. Unit 11. Those portions of NEZ PERCE, LEWIS, and IDAHO COUNTIES within the following boundary: Beginning at the mouth of the Clearwater River, upstream to U.S. 95 bridge near Spalding, then southeast on U.S. 95 to the Graves Creek Road at Cottonwood, then south on said road to the Salmon River, then downstream to the Snake River, then downstream to the mouth of the Clearwater River, the point of beginning. (3-23-94)
- 12. Unit 11A. Those portions of CLEARWATER, NEZ PERCE, LEWIS, and IDAHO COUNTIES within the following boundary: Beginning on the Clearwater River at the U.S. 95 bridge near Spalding, upstream to the South Fork of the Clearwater River, then up the South Fork to Harpster Bridge, then southwest on State Highway 13 to U.S. 95 at Grangeville, then northwest on U.S. 95 to Spalding, the point of beginning. NEZ PERCE NATIONAL HISTORICAL PARK-CLOSED. (3-23-94)
- 13. Unit 13. That portion of IDAHO COUNTY bounded by the Snake River on the west, the Salmon River on the east and north and the White Bird-Pittsburg Landing Road on the south. (3-23-94)
- 14. Unit 14. That portion of IDAHO COUNTY within the following boundary: Beginning at Riggins on the Salmon River, then upstream to Wind River, then up Wind River to Anchor Creek, then up Anchor Creek to Anchor Meadows, then northeast along the Old Wagon Road (Forest Service Trail 313) to the divide between the Salmon River and South Fork Clearwater River, then west on said divide to Square Mountain, then west on the Square Mountain-Gospel Hill Road (Forest Service Road 444) to the Grangeville-Salmon River Road (Forest Service Road 221), then north on said road to State Highway 13 at Grangeville, then west on State 13 to U.S. 95, then

northwest on U.S. 95 to Cottonwood, then south on the Graves Creek Road to the Salmon River, then upstream to Riggins, the point of beginning. NEZ PERCE NATIONAL HISTORICAL PARK-CLOSED. (3-23-94)

- 15. Unit 15. That portion of IDAHO COUNTY within the following boundary: Beginning at Grangeville on State Highway 13, then northeast on State 13 to the South Fork of the Clearwater River, then downstream to the road that goes up Sally Ann Creek, then up said road to the town of Clearwater, then southeast along Forest Service Road 284 to Forest Service Road 464, then east along said road to the watershed divide between the South Fork Clearwater and Selway Rivers, then southeast along said divide over Forest Service Trail 835 to Anderson Butte, then south over Forest Service Trail 505 to Black Hawk Mountain and Soda Creek Point to the Montana Road (Forest Service Road 468), then west on said road to the Red River Ranger Station-Mackay Bar Road (Forest Service Road 222.3), then southwest on said road to Dixie Summit, then west along the watershed divide between the South Fork Clearwater and Salmon Rivers over the Crooked River-Big Creek Divide, Orogrande Summit and Square Mountain to the Moores Guard Station-Adams Ranger Station Road (Forest Service Road 444), then west on said road to the new Grangeville-Salmon River Road (Forest Service Road 221.4), then north on said road to Grangeville, the point of beginning. (3-23-94)
- 16. Unit 16. That portion of IDAHO COUNTY within the following boundary: Beginning at the mouth of the Middle Fork of the Clearwater River, then upstream to the confluence of the Lochsa and Selway Rivers, then east along the watershed divide between the Lochsa and Selway Rivers to the watershed divide between Gedney and Three Links Creeks, then south along said divide to Big Fog Mountain, then along Forest Service Trail 343 to Big Fog Saddle, then south along the Fog Mountain Road (Forest Service Road 319) to the Selway River, then upstream to Meadow Creek, then up the Meadow Creek-Falls Point Road (Forest Service Road 443) to Forest Service Road 464, then west along said road to Forest Service Road 284, then along said road to the town of Clearwater, then west along the road down Sally Ann Creek to State Highway 13, then downstream on the South Fork of the Clearwater River to the Middle Fork of the Clearwater River, the point of beginning. (3-23-94)
- 17. Unit 18. Those portions of IDAHO and ADAMS COUNTIES within the following boundary: Beginning at Riggins, up the Little Salmon River to Rapid River, then up Rapid River to and including the Shingle Creek drainage to the Snake River divide, then south along said divide to Purgatory Saddle at the head of Granite Creek, then down Granite Creek to the Snake River, then downstream to Pittsburg Landing, then east on the Pittsburg Landing-Whitebird Road to the Salmon River, then upstream to Riggins, the point of beginning. (3-23-94)
- 18. Unit 21A. That portion of LEMHI COUNTY within the drainage of the east side of the Salmon River downstream from and including the Carmen Creek drainage to the town of North Fork, and that portion of the North Fork of the Salmon River drainage east of U.S. 93 between the town of North Fork and the Idaho-Montana State line.

 (2-7-95)
- 19. Unit 22. Those portions of IDAHO, ADAMS, and WASHINGTON COUNTIES within the following boundary: Beginning at the mouth of Granite Creek on the Snake River, then up Granite Creek to Purgatory Saddle located on the watershed divide between Rapid River and Snake River, then south along said divide to Lick Creek Lookout, then along the watershed divide between Boulder Creek and the Weiser River to the watershed divide between Mud Creek and the Weiser River, then south along said divide to U.S. 95, then southwest on U.S. 95 to Cambridge, then northwest on State Highway 71 to Brownlee Dam, then down the Snake River to Granite Creek, the point of beginning.
- 20. Unit 23. Those portions of IDAHO, ADAMS, and VALLEY COUNTIES within the drainage of the south side of the Salmon River from its confluence with the Little Salmon River upstream to the French Creek-Burgdorf-Summit Creek Road; those portions of the French Creek, Lake Creek and Summit Creek drainages west of the French Creek-Burgdorf-Summit Creek Road; and within the Little Salmon River drainage, EXCEPT that portion on the north side of Rapid River from the mouth upstream to and including Shingle Creek drainage. (2-7-95)
- 21. Unit 28. That portion of LEMHI COUNTY within the drainage of the Salmon River south and west of the river from the mouth of the Middle Fork of the Salmon River upstream to, but excluding, the Ellis Creek and Morgan Creek drainages to the Custer County line, and that portion of the north side of Camas Creek and north of the Camas Creek Trail (Forest Service Trail 134) upstream from and including the Yellowjacket Creek drainage.(2-7-95)
 - 22. Unit 29. That portion of LEMHI COUNTY within the Lemhi River drainage south and west of

State Highway 28 and that portion of the Salmon River drainage east of the Salmon River from the Salmon River bridge in the City of Salmon upstream to and including the Poison Creek drainage. (2-7-95)

- 23. Unit 30. That portion of LEMHI COUNTY within the Lemhi River drainage north and east of State Highway 28 and north and west of State Highway 29 and that portion of the Salmon River drainage east of the Salmon River from the U.S. 93 bridge in the City of Salmon downstream to, but excluding, the Carmen Creek drainage.

 (2-7-95)
- 24. Unit 31. That portion of WASHINGTON COUNTY within the following boundary: Beginning at Brownlee Dam on the Snake River, then southeast on State Highway 71 to U.S. 95, then southwest on U.S. 95 to the Snake River at Weiser, then down the Snake River to Brownlee Dam, the point of beginning. (3-23-94)
- 25. Unit 32. Those portions of ADAMS, BOISE, GEM, PAYETTE, VALLEY, and WASHINGTON COUNTIES within the following boundary: Beginning at Banks, then down State Highway 55 to Floating Feather Road, then west on said road to State Highway 16, then north on State 16 to State Highway 52, then north on State 52 to the Payette River, then downstream (EXCLUDING PAYETTE RIVER ISLANDS) to the Snake River, then downstream to Weiser, then northeast on U.S. 95 to the Emmett-Council Road in Indian Valley, then south on said road to the Sheep Creek Road, then east on the Sheep Creek Road to the Squaw Creek Road, then south on the Squaw Creek Road to Ola, then northeast on the Ola-Smiths Ferry Road to High Valley, then south on the High Valley-Dry Buck Road to Banks, the point of beginning. EXCEPT THAT PORTION OF PAYETTE COUNTY IN UNIT 32 CLOSED.
- 26. Unit 32A. Those portions of ADAMS, GEM, VALLEY, and WASHINGTON COUNTIES within the following boundary: Beginning at U.S. 95 on the watershed divide between Weiser River and Mud Creek, then southeast along the watershed divide between Weiser River and Little Salmon River to No Business Lookout, then south along the watershed divide between Weiser River and North Fork Payette River to Lookout Peak, then south along the watershed divide between Squaw Creek and North Fork Payette River to the Smiths Ferry-Ola Road, then northeast on said road to Smiths Ferry, then down the North Fork to Banks, then northwest on the Banks-Dry Buck-High Valley Road to the Ola-High Valley Road, then west on said road to Ola, then north on the Squaw Creek Road to the Sheep Creek Road, then west on the Sheep Creek Road to the Emmett-Council Road, then north on said road to U.S. 95 in Indian Valley, then north on U.S. 95 to the watershed divide between the Weiser River and Mud Creek, the point of beginning.
- 27. Unit 33. Those portions of BOISE and VALLEY COUNTIES within the North Fork of the Payette River drainage east of the river and south of the Packer John Lookout Road, and the drainage of the Middle and South Forks of the Payette River, (EXCEPT the drainage of the Deadwood River upstream from and including Nine Mile Creek on the west side, and No Man Creek on the east side), and that portion of the South Fork of the Payette River drainage downstream from and including the Lick Creek drainage on the north side of the South Fork of the Payette River and downstream from, but excluding, the Huckleberry Creek drainage on the south side of the South Fork of the Payette River.
- 28. Unit 36B. That portion of CUSTER COUNTY within the Salmon River drainage on the north and west side of the Salmon River from and including the Ellis Creek drainage upstream to, but excluding, the Yankee Fork drainage. (2-7-95)
- 29. Unit 37. Those portions of CUSTER and LEMHI COUNTIES within the Salmon and Pahsimeroi River drainages east of the Salmon River, south and west of the Ellis-May-Howe Highway, and north and east of U.S. 93 between the U.S. 93 bridge across the Salmon River south of the town of Challis and Willow Creek Summit.

(2-7-95)

30. Unit 38. Those portions of ADA, BOISE, CANYON, ELMORE, GEM, and PAYETTE COUNTIES within the following boundary: Beginning at the confluence of the Payette and Snake Rivers, then up the Payette River (INCLUDING ISLANDS) to State Highway 52 near Emmett, then south on State 52 to State Highway 16, then south on State 16 to Floating Feather Road, then east on said road to State Highway 55, then south on State 55 to State Highway 44, then east on State 44 to Boise, then south on Interstate 84 to Mountain Home, then south on State Highway 51 to the Snake River, then downstream (INCLUDING ISLANDS) to the Idaho-Oregon state line, then north on the state line to the Payette River, the point of beginning. LAKE LOWELL SECTOR OF DEER FLAT

NATIONALWILDLIFE REFUGE-CLOSED.

(3-23-94)

- 31. Unit 39. Those portions of ADA, BOISE, and ELMORE COUNTIES within the following boundary: Beginning at the City of Boise, then southeast on Interstate 84 to Mountain Home, then northeast on the Mountain Home-Dixie-Anderson Ranch Dam Road to Anderson Ranch Dam, then up the South Fork of the Boise River to Fall Creek (center of Anderson Ranch Reservoir), then up Fall Creek to the Anderson Ranch Reservoir-Fall Creek-Trinity Mountain-Rocky Bar-James Creek Road, then north on said road to James Creek Summit, then east along the watershed divide between the South and Middle Forks of the Boise River to the intersection of the Camas, Blaine and Elmore County lines, then north along the watershed divide between the Boise and Salmon Rivers to the watershed divide between the Boise and South Fork of the Payette Rivers, then west along said divide to Hawley Mountain, then northwest along said divide between the Payette River and the South Fork Payette River to Banks, then south on State Highway 55 to State Highway 44, then east on State 44 to Boise, the point of beginning. THE AREA BETWEEN STATE HIGHWAY 21 AND THE NEW YORK CANAL FROM THE NEW YORK CANAL DIVERSION DAM DOWNSTREAM TO BOISE CITY LIMITS-CLOSED. (3-23-94)
- 32. Unit 40. That portion of OWYHEE COUNTY within the following boundary: beginning on the Snake River at the Idaho-Oregon State line, upstream to Grandview, then southeast on State Highway 78 to the Poison Creek Road, then southwest on the Poison Creek-Mud Flat-Deep Creek-Cliffs Road to the North Fork of the Owyhee River, then downstream to the Idaho-Oregon State line, then north to the Snake River, the point of beginning.

 (2-7-95)
- 33. Unit 41. That portion of OWYHEE COUNTY within the following boundary: beginning at Grandview on the Snake River, then southeast on State Highway 78 to the Poison Creek Road, then southwest on the Poison Creek-Mud Flat Road to Poison Creek Summit, then southeast along the watershed divide between the drainages of Poison, Shoofly and Jacks Creeks, and the drainage of Battle Creek to the El Paso Natural Gas Pipeline, then south along the pipeline to the Idaho-Nevada State line, then east to the Rogerson-Three Creek-Jarbidge Road, then north on Rogerson-Three Creek-Jarbidge Road to the Jarbidge River, then downstream to the West Fork of the Bruneau River, then downstream to State Highway 51, then north on State Highway 51 to the Snake River, then downstream (EXCLUDING ISLANDS) to Grandview, the point of beginning.
- 34. Unit 43. Those portions of CAMAS and ELMORE COUNTIES within the following boundary: Beginning at the confluence of the South Fork of the Boise River and Fall Creek (center of Anderson Ranch Reservoir), then up Fall Creek to the Anderson Ranch Reservoir-Fall Creek-Trinity Mountain-Rocky Bar-James Creek Road, then north on said road to James Creek Summit, then east along the watershed divide between the Middle and South Forks of the Boise River to the intersection with the Elmore-Camas County line, then north along said county line to the junction with the Camas-Blaine County line, then southeast along said county line to the Dollarhide Summit-Carrie Creek-Little Smoky Creek Road (U.S. Forest Service Road 227), then southwest on said road to the Five Points Creek-Couch Summit Road (U.S. Forest Service Road 094), then south on said road to Couch Summit, then west along the South Fork of the Boise River-Camas Creek watershed divide to Iron Mountain, then southwest on the Forest Service trail to and down the Middle Fork of Lime Creek to Lime Creek (Forest Service Trails 050 and 049), then downstream to the South Fork of the Boise River (middle of Anderson Ranch Reservoir) to the confluence of Fall Creek, the point of beginning.
- 35. Unit 54. Those portions of CASSIA and TWIN FALLS COUNTIES within the following boundary: beginning at Burley, then west on U.S. 30 to U.S. 93 west of Twin Falls, then south on U.S. 93 to the Idaho-Nevada State line, then east along the state line to the Oakley-Goose Creek Road, then north on Oakley-Goose Creek Road to Oakley, then north on State Highway 27 to Burley, the point of beginning. (2-7-95)
- 36. Unit 55. That portion of CASSIA COUNTY within the following boundary: beginning at Burley, then south on State Highway 27 to Oakley, then south on the Oakley-Goose Creek Road to the Idaho-Utah State line, then east on the state line to the Strevell-Malta Road, then north on Strevell-Malta Road to Malta and State Highway 81, then northwest on State Highway 81 to Burley, the point of beginning. (2-7-95)
- 37. Unit 63A. Those portions of BONNEVILLE, JEFFERSON, and MADISON COUNTIES within the following boundary: beginning at Idaho Falls, then east on U.S. 26 to the spot directly above the Heise measuring cable (about 1.5 miles upstream from Heise Hot Springs), then north across the South Fork of the Snake River to the

Heise-Archer-Lyman Road (Snake River Road), then northwest on Heise-Archer-Lyman Road to U.S. 191, then north on U.S. 191 to Rexburg, then west on State Highway 33 to Interstate 15 (Sage Junction), then south on Interstate 15 to Idaho Falls, then east on Broadway Street to U.S. 26, the point of beginning. (2-7-95)

- 38. Unit 68A. Those portions of BANNOCK, BINGHAM, BONNEVILLE, and POWER COUNTIES within the following boundary: Beginning at American Falls, then northeast on State Highway 39 to U.S. 26 near Blackfoot, then east on U.S. 26 to Interstate 15, then north on Interstate 15 to Idaho Falls, then east on Broadway Street to U.S. 91 (Old Yellowstone Highway), then south on U.S. 91 to Interstate 15, then south on Interstate 15 to Interstate 86, then southwest on Interstate 86 to American Falls, the point of beginning. (3-23-94)
- 39. Unit 73. Those portions of BANNOCK, FRANKLIN, POWER, and ONEIDA COUNTIES within the following boundary: beginning on U.S. 91 at the Idaho-Utah State line, then north to Arimo, then northwest on the Arimo-Garden Gap-Rattlesnake Road to the Mink Creek Highway, then south along Mink Creek Highway to the Arbon Valley Highway near Pauline, then south on the Arbon Valley Highway to State Highway 37, then west to Holbrook, then south on the Holbrook-Stone Road to the Idaho-Utah State line, then east along the state line to U.S. 91, the point of beginning. (2-7-95)
- 40. Unit 74. Those portions of BANNOCK, CARIBOU, and FRANKLIN COUNTIES within the following boundary: beginning at Preston, then north on U.S. 91 to Interstate 15, then north on Interstate 15 to U.S. 30N, then east on U.S. 30N to the Pebble-Bancroft County Road (old U.S. 30N), then northeast to State Highway 34, then south on State Highway 34 to Preston, the point of beginning. (2-7-95)
- 41. Unit 77. That portion of FRANKLIN COUNTY within the following boundary: beginning at U.S. 91 on the Idaho-Utah State line, then north to Preston, then north on State Highway 34 to Cleveland Bridge, then south on the county road to Maple Grove Hot Springs, then east on the Hot Springs-Strawberry Canyon Road to the Strawberry Canyon-Emigration Canyon Road, then east to the Franklin-Bear Lake County line, then south on the Franklin-Bear Lake County line to the ridge at the head of Hillyard Canyon, then west approximately one mile along the ridge to the Franklin Basin Road, then south to the Idaho-Utah State line, then west on the state line to U.S. 91, the point of beginning.

701. -- 799. (RESERVED).

800. WILD TURKEY CONTROLLED HUNT AREA DESCRIPTIONS.

- 01. Hunt Area 901-1. That portion of Game Management Unit 1 within Boundary County.
 - (12-12-95)T
- 02. Hunt Area 901-2. That portion of Game Management Unit 1 within Boundary County.
 - (12-12-95)T
- 03. Hunt Area 901-3. That portion of Game Management Unit 1 within Bonner County. (12-12-95)T
- 04. Hunt Area 901-4. That portion of Game Management Unit 1 within Bonner County. (12-12-95)T
- 05. Hunt Area 901-5. That portion of Game Management Unit 1 within Bonner County. (12-12-95)T
- 06. Hunt Area 902-1. All of Game Management Unit 2 EXCEPT Farragut State Park and Farragut WMA is closed. (12-12-95)T
- 07. Hunt Area 902-2. All of Game Management Unit 2 EXCEPT Farragut State Park and Farragut WMA is closed. (12-12-95)T
- 08. Hunt Area 902-3. All of Game Management Unit 2 EXCEPT Farragut State Park and Farragut WMA is closed. (12-12-95)T
 - 09. Hunt Area 903-1. All of Game Management Unit 3. (12-12-95)T

IDAHO ADMINISTRATIVE CODE - 1996 Department of Fish and Game		IDAPA 13.01.09 Taking of Game Birds	
10.	Hunt Area 903-2. All of Game Management Unit 3.	(12-12-95)T	
11.	Hunt Area 903-3. That portion of Game Management Unit 3 south of Inters	state 90. (12-12-95)T	
12.	Hunt Area 903-4. That portion of Game Management Unit 3 north of Inters	state 90. (12-12-95)T	
13.	Hunt Area 903-5. That portion of Game Management Unit 3 north of Inters	state 90. (12-12-95)T	
14.	Hunt Area 903-6. That portion of Game Management Unit 3 north of Inters	state 90. (12-12-95)T	
15.	Hunt Area 904-1. All of Game Management Unit 4.	(12-12-95)T	
16.	Hunt Area 904-2. All of Game Management Unit 4.	(12-12-95)T	
17.	Hunt Area 904-3. All of Game Management Unit 4.	(12-12-95)T	
18.	Hunt Area 905-1. All of Game Management Unit 5.	(12-12-95)T	
19.	Hunt Area 905-2. All of Game Management Unit 5.	(12-12-95)T	
20.	Hunt Area 905-3. All of Game Management Unit 5.	(12-12-95)T	
21.	Hunt Area 906-1. All of Game Management Unit 6.	(12-12-95)T	
22.	Hunt Area 906-2. All of Game Management Unit 6.	(12-12-95)T	
23.	Hunt Area 906-3. All of Game Management Unit 6.	(12-12-95)T	
24.	Hunt Area 938-1. All of Game Management Unit 38.	(12-12-95)T	
25.	Hunt Area 968A-1. All of Game Management Unit 68A.	(12-12-95)T	
26.	Hunt Area 968A-2. All of Game Management Unit 68A.	(12-12-95)T	
27.	Hunt Area 968A-3. All of Game Management Unit 68A.	(12-12-95)T	
28.	Hunt Area 977-1. Those portions of Units 73, 74, and 77 within Franklin Co	ounty. (12-12-95)T	
29.	Hunt Area 977-2. Those portions of Units 73, 74, and 77 within Franklin Co	ounty. (12-12-95)T	
30.	Hunt Area 977-3. Those portions of Units 73, 74, and 77 within Franklin C	ounty. (12-12-95)T	
01 899.	(RESERVED).		
	ATORY GAME BIRD SEASONS, BAG AND POSSESSION LIMITS. eason, bag, and possession limits shall apply to each species as follows:	(7-1-93)	
01.	Mourning Dove.	(7-1-93)	
a.	The following season dates apply STATEWIDE: September 1 through Sept	ember 30, annually. (10-26-94)	
b.	Daily bag limit is ten (10).	(7-1-93)	
c.	Possession limit after the first day of the season is twenty (20).	(7-1-93)	
02.	Ducks Including Mergansers and American Coot.	(7-1-93)	
02.	Ducks Including Mergansers and American Coot.	(7-	

- a. Area 1 is that area designated by the U.S. Fish and Wildlife Service as Waterfowl Zone 1 and includes the following counties: Bannock; Bingham EXCEPT that portion within the Blackfoot Reservoir drainage; Power east of State Highway 37 and State Highway 39; and, all lands, including private holdings, within the Fort Hall Indian Reservation. Area 1 1995 season for ducks (including mergansers) and American coot: October 7, 1995 through January 7, 1996.
- b. Area 2 is that area designated by the U.S. Fish and Wildlife Service as Waterfowl Zone 2 and includes the following counties or portions of counties: Adams; Bear Lake; Benewah; Bingham within the Blackfoot Reservoir drainage; those portions of Blaine west of State Highway 75, south and east of U.S. Highway 93, and between State Highway 75 and U.S. Highway 93 north of U.S. Highway 20 outside the Silver Creek drainage; Bonner; Bonneville; Boundary; Butte; Camas; Caribou EXCEPT the Fort Hall Indian Reservation; Cassia within the Minidoka National Wildlife Refuge; Clark; Clearwater; Custer; Elmore within the Camas Creek drainage; Franklin; Fremont; Idaho; Jefferson; Kootenai; Latah; Lemhi; Lewis; Madison; Nez Perce; Oneida; Power within the Minidoka National Wildlife Refuge; Shoshone; Teton; and Valley Counties. Area 2 1995 season for ducks (including Mergansers) and American coot: October 7, 1995 through January 7, 1996.
- c. Area 3 is that area designated by the U.S. Fish and Wildlife Service as Waterfowl Zone 3 and includes the following counties or portions of counties: Ada; those portions of Blaine between State Highway 75 and U.S. Highway 93 south of U.S. Highway 20, and between State Highway 75 and U.S. Highway 93 north of U.S. Highway 20 within the Silver Creek drainage; Boise; Canyon; Cassia EXCEPT the Minidoka National Wildlife Refuge; Elmore EXCEPT the Camas Creek drainage; Gem; Gooding; Jerome; Lincoln; Minidoka; Owyhee; Payette; Power west of State Highway 37 and State Highway 39 EXCEPT the Minidoka National Wildlife Refuge; Twin Falls; and Washington Counties. Area 3 1996 season for ducks (including mergansers) and American coot: October 7, 1995 through October 15, 1995, and October 28, 1995 through January 19, 1996.
- d. Statewide daily bag limits in Area 1, 2, and 3 for ducks (including mergansers) is six (6) of any kind and shall not include more than the following: (8-21-95)T

i.	One (1) female mallard;	(8-21-95)T
ii.	Two (2) pintails;	(8-21-95)T
iii.	One (1) canvasback;	(8-22-94)
iv.	Two (2) redheads.	(8-22-94)
e.	Statewide bag limit in Area 1, 2, and 3 for American coot: Twenty-five (25).	(8-22-94)
f.	Statewide possession limits after the first day of the season:	(7-1-93)
i.	Ducks (including mergansers): Twice the daily bag limit.	(7-1-93)
ii.	American coot: Twenty-five (25).	(7-1-93)
03.	Common Snipe.	(7-1-93)

- a. Area 1 is that area designated by the U.S.Fish and Wildlife Service as Waterfowl Zone 1 and includes the following counties or portions of counties: Bannock; Bingham EXCEPT that portion within the Blackfoot Reservoir drainage; Power east of State Highway 37 and State Highway 39; and all lands, including private holdings, within the Fort Hall Indian Reservation. Area 1 1994 season for common snipe: October 7, 1995, through January 7, 1996.
- b. Area 2 is that area designated by the U.S. Fish and Wildlife Service as Waterfowl Zone 2 and includes the following counties or portions of counties: Adams; Bear Lake; Benewah; Bingham within the Blackfoot Reservoir drainage; those portions of Blaine west of State Highway 75, south and east of U.S. Highway 93, and between State Highway 75 and U.S. Highway 93 north of U.S. Highway 20 outside the Silver Creek drainage;

Bonner; Bonneville; Boundary; Butte; Camas; Caribou EXCEPT the Fort Hall Indian Reservation; Cassia within the Minidoka National Wildlife Refuge; Clark; Clearwater; Custer; Elmore within the Camas Creek drainage; Franklin; Fremont; Idaho; Jefferson; Kootenai; Latah; Lemhi; Lewis; Madison; Nez Perce; Oneida; Power within the Minidoka National Wildlife Refuge; Shoshone; Teton; and Valley Counties. Area 2 1995 season for common snipe: October 7, 1995, through January 19, 1996.

c. Area 3 is that area designated by the U.S. Fish and Wildlife Service as Waterfowl Zone 3 and includes the following counties or portions of counties: Ada; those portions of Blaine between State Highway 75 and U.S. Highway 93 south of U.S. Highway 20, and between State Highway 75 and U.S. Highway 93 north of U.S. Highway 20 within the Silver Creek drainage; Boise; Canyon; Cassia EXCEPT the Minidoka National Wildlife Refuge; Elmore EXCEPT the Camas Creek drainage; Gem; Gooding; Jerome; Lincoln; Minidoka; Owyhee; Payette; Power west of State Highway 37 and State Highway 39 EXCEPT the Minidoka National Wildlife Refuge; Twin Falls; and Washington Counties. Area 3 1995 season for common snipe: October 7, 1995 through January 19, 1996.

(8-21-95)T

- d. Statewide daily bag limit for Area 1, 2, and 3 for common snipe: Eight (8). (8-22-94)
- e. Statewide possession limit after the first day of the season for Area 1, 2, and 3 for common snipe: (8-22-94)
- 04. Geese Including Dark Geese Black Brant, Canada, Emperor, and White-Fronted; and Light Geese Ross' and Snow: (9-1-93)
- a. Area 1 includes the following counties: Benewah; Bonner; Boundary; Clearwater; Idaho; Kootenai; Latah; Lewis; Nez Perce; and Shoshone Counties. (9-1-93)
- b. Area 2 includes the following counties or portions of counties: Ada; Adams; Boise; Canyon; those portions of Elmore north and east of Interstate 84, and south and west of Interstate 84 west of State Highway 51, EXCEPT that portion within the Camas Creek drainage; Gem; Owyhee west of State Highway 51; Payette; Valley; and Washington Counties. (9-1-93)
- c. Area 3 includes the following counties or portions of counties: Blaine; Camas; Cassia; those portions of Elmore south of Interstate 84 east of State Highway 51, and within the Camas Creek drainage; Gooding; Jerome; Lincoln; Minidoka; Owyhee east of State Highway 51; and Twin Falls Counties. (8-22-94)
- d. Area 4 includes the following counties or portions of counties: Bear Lake; Bingham within the Blackfoot Reservoir drainage; Bonneville; Butte; Caribou EXCEPT the Fort Hall Indian Reservation; Clark; Custer; Franklin; Fremont; Jefferson; Lemhi; Madison; Oneida; Power west of State Highway 37 and State Highway 39; and Teton Counties. EXCEPT, Fremont and Teton Counties are CLOSED to the taking of light geese. (9-1-93)
- e. Area 5 is that area designated by the U.S. Fish and Wildlife Service as Waterfowl Zone 1 and includes the following counties or portions of counties: Bannock; Bingham EXCEPT that portion within the Blackfoot Reservoir drainage; Power east of State Highway 37 and State Highway 39; and, all lands, including private holdings, within the Fort Hall Indian Reservation. (7-1-93)

f.	1995 seasons:	(8-21-95)T
i.	Area 1: September 30, 1995 through January 7, 1996.	(8-21-95)T
ii.	Area 2: September 30, 1995 through January 7, 1996.	(8-21-95)T
iii.	Area 3: September 30, 1995 through January 7, 1996.	(8-21-95)T
iv.	Area 4: September 30, 1995 through January 7, 1996.	(8-21-95)T
v.	Area 5: October 7, 1995 through January 14, 1996.	(8-21-95)T

IDAHO ADMINISTRATIVE CODE - 1996 Department of Fish and Game

IDAPA 13.01.09 Taking of Game Birds

- g. Daily bag limit: (7-1-93)
- i. Areas 1, 4, and 5: Four (4) in the aggregate and shall not include more than three (3) light geese or two (2) white- fronted geese. (8-21-95)T
 - ii. Area 2: three (3) in the aggregate and shall not include more than two (2) white-fronted geese. (8-22-94)
 - iii. Area 3: Three (3) in the aggregate and shall not include more than two (2) dark geese. (8-22-94)
- iv. Areas 4 and 5: Three (3) in the aggregate and shall not include more than two (2) white-fronted geese. (9-1-93)
 - h. Possession limit after the first day of the season: (7-1-93)
- i. Areas 1, 4 and 5: Eight (8) in the aggregate and shall not include more than six (6) light geese or four (4) white-fronted geese. (8-21-95)T
 - ii. Area 2: Six (6) in the aggregate and shall not include more than four (4) white-fronted geese. (8-21-95)T
- iii. Area 3: Six (6) in the aggregate and shall not include more than four (4) dark geese. (8-21-95)T 901. -- 999. (RESERVED).